

Shoreline Route

Cycling Itinerary



Shoreline Route

Enjoy the quiet countryside and sweeping water views on this relaxing looped route from Napanee, along the shoreline of Lake Ontario and back. Find farms with fruit stands for sampling local goods, apple orchards and berry picking stops. Sample local wines at vineyards on the waterfront, craft brews and refreshments at a unique farmland brewery. Marvel at the rich pasture lands interspersed with a variety of agricultural buildings, interesting barns and original limestone buildings.

Ride along the Loyalist Parkway and learn more about local history at the quaint museum and information centre in the small village of Bath. Pull over at one of the many lookout stops following the Great Lakes Waterfront Trail to Adolphustown and enjoy the views across the Adolphus Reach, the main mariners entry to the larger nearby Bay of Quinte. Ride an added 4km to the roads' terminus and see the Glenora Ferry that makes the connection a short distance across the water to Prince Edward County. Circle back to Napanee cycling the idyllic backroads around Hay Bay on the northern portion of this loop ride.

Route info

CYCLING ROUTE

71km (44m)

CYCLING IN

South Eastern Ontario, Lennox & Addington County

EXPERIENCE RATING


Moderate to challenging, recommended for cyclists with experience riding on shared roads

Digital maps

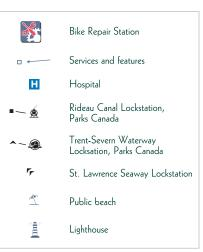
Shoreline Route – Cycling Itinerary














Places to Stop

- Numerous farmstops, wineries, cideries and craft breweries
- Shops and cafes, Napanee and Bath
- Museum of Lennox & Addington, Napanee
- Napanee Conservation Park and Napanee River
- MacKinnon Brothers Brewing Company
- Centennial & Loyalist Park, Bath
- Loyalist Trading Company, Conway
- Bergeron Estate Winery and Cider Co.
- Glenora Ferry
- Old Hay Bay Church
- St. Alban's Centre
- 33 Vines
- Loyalist Trading Company

There are a number of options to modify this itinerary:

- Start in alternate locations: Napanee, Bath, Adolphustown or Glenora
- Distance can be reduced by riding County Road 22
- This cycling route can be extended east following the Great Lakes Waterfront Trail towards Amherstview and Kingston, or west connecting from Prince Edward County using the Glenora Ferry
- Combine this itinerary with other cycling routes in Lennox & Addington County





DISTANCE

71km (44m)



Logistics

Route

- Fully paved roads, majority with paved shoulders
- Some busier roads, near towns
- Smaller quieter secondary roads
- · Generally flat, few rolling hills
- Suitable for all types of bikes

Cautions & Notes

- Busier road sections in and out of Napanee should be cycled with caution, some paved shoulders
- Route on Highway 33/Loyalist Parkway has fully paved shoulders
- Much of this route follows the Great Lakes Waterfront Trail
- Increased vehicle traffic on summer weekends and holidays
- Potential for strong headwinds

Park & Start

- Museum of Lennox & Addington or other town municipal parking lots, Napanee
- Bergeron Estate Winery, Adolphustown
- · Town streets, Bath
- · Ferry docks, Glenora

Services

NAPANEE

- Accommodations
- Restaurants/cafés
- Food/groceries/ convenience stores
- Gas stations
- Public washrooms
- Bank ATM
- Shopping
- Attractions

BATH

- Accommodations
- Restaurants/cafés
- Food/groceries/ convenience store
- Public washrooms
- Bank ATM
- Attractions

ADOLPHUSTOWN/ GLENORA FERRY

- Accommodations
- Public washroom



Information Links

Visitor Information

South Eastern Ontario website: southeasternontario.ca

Lennox & Addington: naturallyla.ca

Additional Information

More cycling routes in Lennox & Addington: naturallyla.ca/cycling

Glenora Ferry: ontario.ca/page/ferry-services

Great Lakes Waterfront Trail maps: waterfronttrail.org

For cycling routes, maps and certified bicycle friendly places to eat, visit & sleep: ontariobybike.ca/southeasternontario

Disclaimer: The maps and itineraries have been developed to assist in planning bicycle trips throughout South Eastern Ontario. The majority of routes are on shared roadways and cyclists must use these streets, as well as any trails, with caution. Always wear the proper safety gear when cycling, ride sensibly and abide by all laws. Each route should be evaluated by each individual cyclist based on their level of experience, comfort level in cycling in traffic, weather conditions, time of day, and any road obstacles. South Eastern Ontario and Lennox & Addington County do not assume any liability whatsoever for cyclists travelling upon these routes.

